## SEPTEMBER SUPPORTING MAP BOOK

RIVERINA BIOREGION REGIONAL FOREST ASSESSMENT RIVER RED GUMS AND WOODLAND FORESTS





Riverina Bioregion Regional Forest Assessment River Red Gums and woodland forests

PRELIMINARY ASSESSMENT REPORT

Supporting A3 Map Book

The supporting A3 map book is to be read in conjunction

with the Preliminary Assessment Report. It has been

designed to provide additional mapping detail than the A4

documents provided within the Preliminary Assessment

Report, and allows the reader to more readily distinguish

features of interest throughout the study area.

Figure numbers in the map book correspond with those in

the Preliminary Assessment Report and not all figures have

been represented.

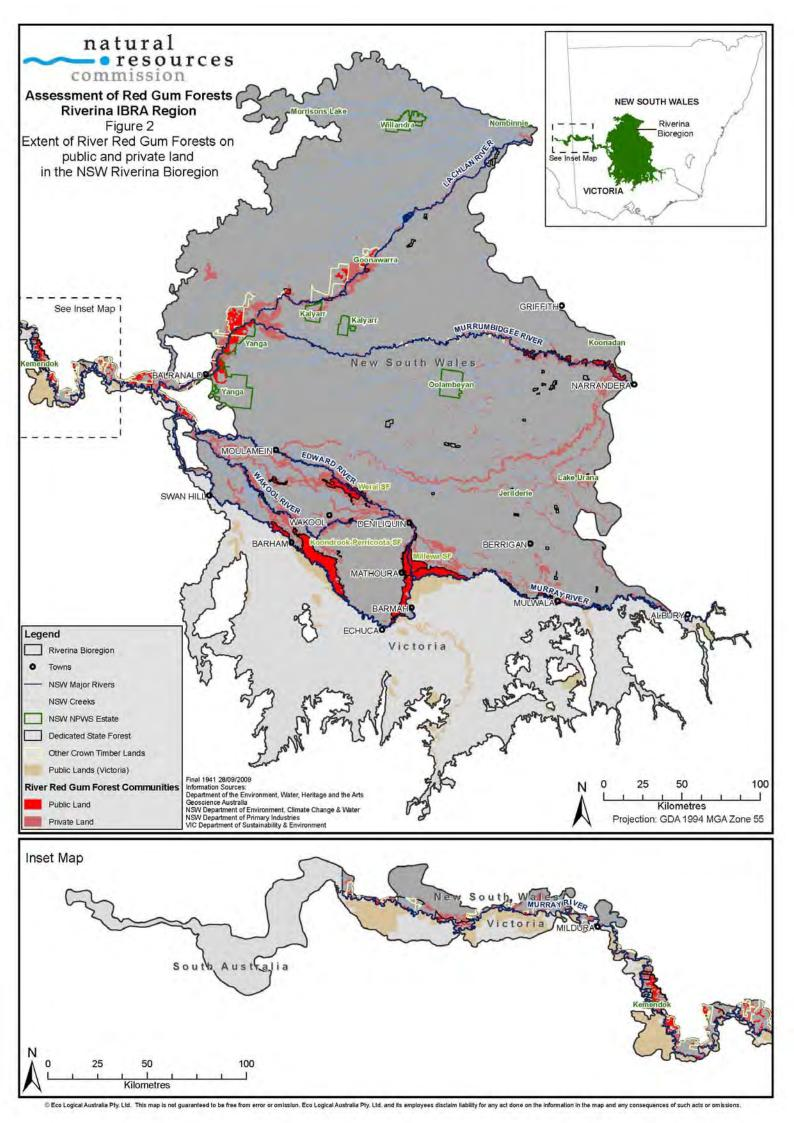
Document No: D09/3137

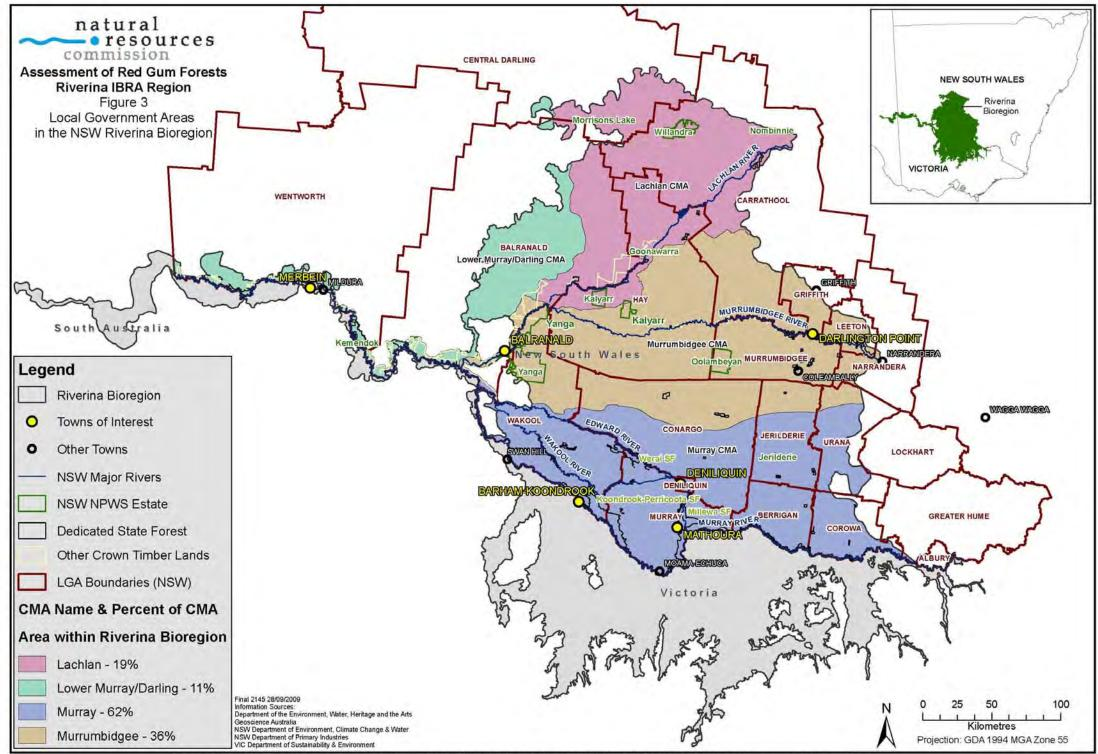
ISBN: 978 1 921050 52 7

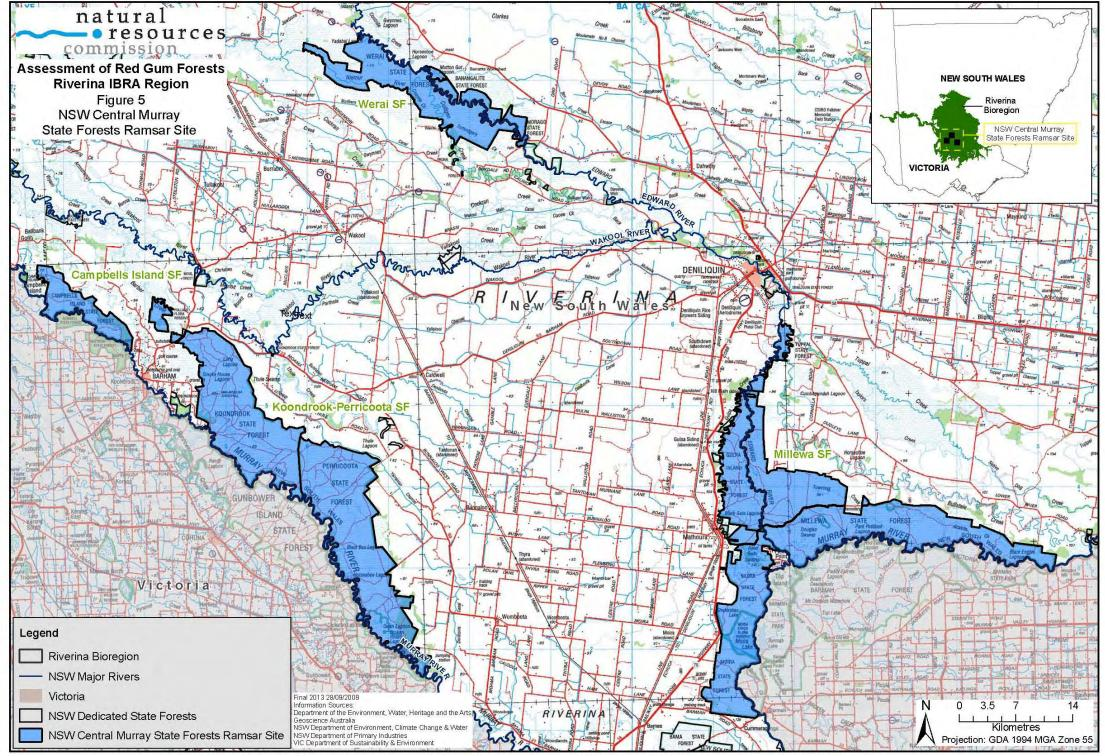
## Table of Figures

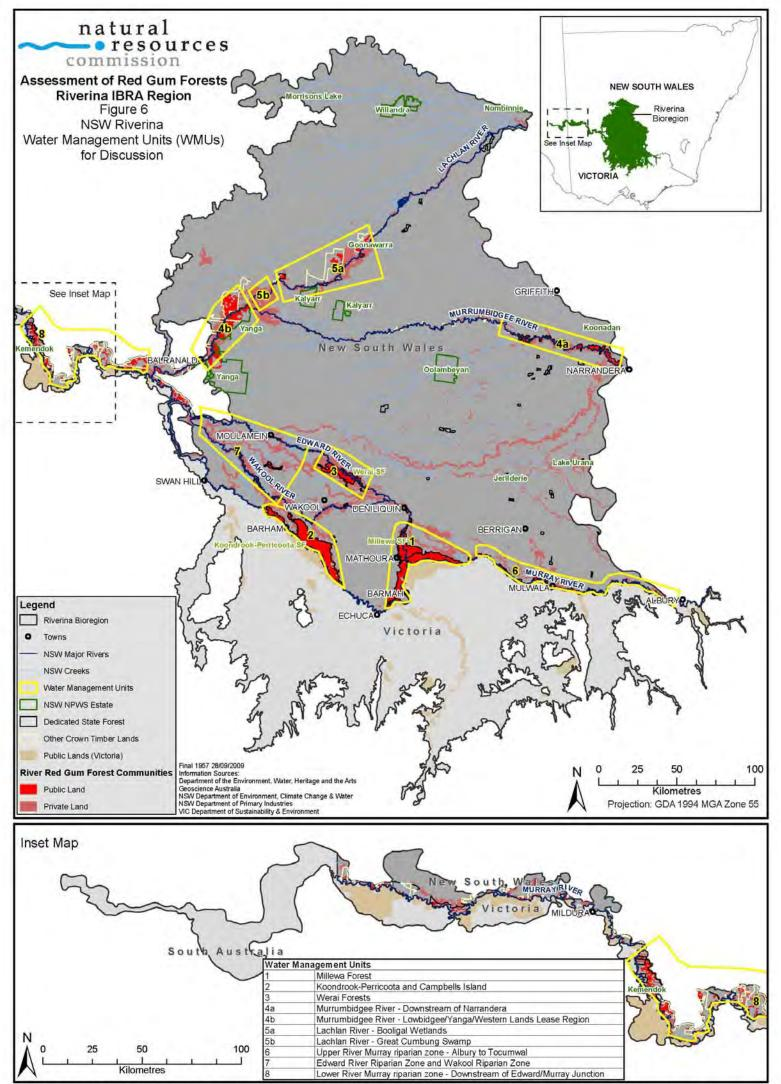
Figure 2	Extent of River Red Gum Forests on Public and Private Land in
	the NSW Riverina Bioregion
Figure 3	Local Government Areas in the NSW Riverina Bioregion
Figure 5	NSW Central Murray State Forests Ramsar site
Figure 6	NSW Riverina Water Management Units (WMUs) for discussion
Figure 7	Distribution of vegetation groups within all state forests in the
	NSW Riverina
Figure 8	Distribution of vegetation groups within Millewa Forests
Figure 9	Distribution of vegetation groups within Koondrook-Perricoota
	Forests
Figure 10	Distribution of vegetation groups within Werai Forests
Figure 11	Distribution of vegetation groups within the Lachlan region
Figure 12	Distribution of vegetation groups within the Murrumbidgee
	region
Figure 19	Broad distribution of woody and non-woody vegetation in the
	Riverina
Figure 20	Forest Groups used for conservation value assessment
Figure 21	Threatened fauna records in the NSW Riverina
Figure 22	Threatened flora records in the NSW Riverina
Figure 23	EEC distribution within State Forests in the NSW Riverina
Figure A6.3	Towns of interest
Figure 24	Indicative traditional Aboriginal language groups
Figure 33	Barmah-Millewa inundation extents for NSW (NSW regulators
	open for flows < 25,000 ML/d, all regulators open for flows >
	25,000 ML/d) (Water Tech 2009, Figure 7-2, p.37)

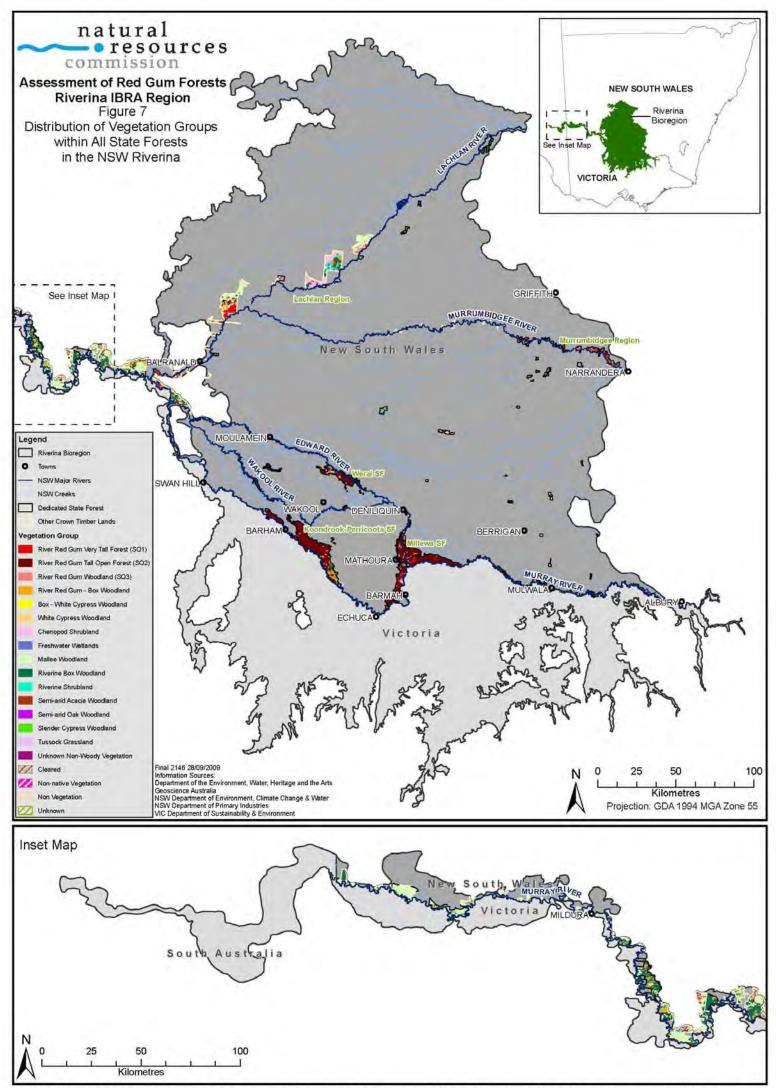
Figure 34	Barmah-Millewa inundation extent of floodplain vegetation
	communities for 15,000 ML/d (at Yarrawonga Weir), all NSW
	regulators open (Water Tech 2009, Appendix B1-3, p50)
Figure 35	Barmah-Millewa inundation extent of floodplain vegetation
	communities for 25,000 ML/d (at Yarrawonga Weir), all
	regulators open (Water Tech 2009, Appendix B1-5, p.52)
Figure 36	Barmah-Millewa inundation extent of floodplain vegetation
	communities for 45,000 ML/d (at Yarrawonga Weir), all
	regulators open (Water Tech 2009, Appendix B1-7, p.54)
Figure 37	Barmah-Millewa inundation extent of floodplain vegetation
	communities for 60,000 ML/d (at Yarrawonga Weir), all
	regulators open (Water Tech 2009, Appendix B1-8, p.55)
Figure 38	Modelled maximum inundation extents for
	Koondrook-Perricoota – 2000 ML/d (DHI 2008)
Figure 39	Modelled maximum inundation extents for
	Koondrook-Perricoota – 6000 ML/d (DHI 2008)
Figure 40	Conceptual diagram illustrating hydrological links between
	Werai Forests and Millewa Forests (GHD 2009, Figure 38, p144)

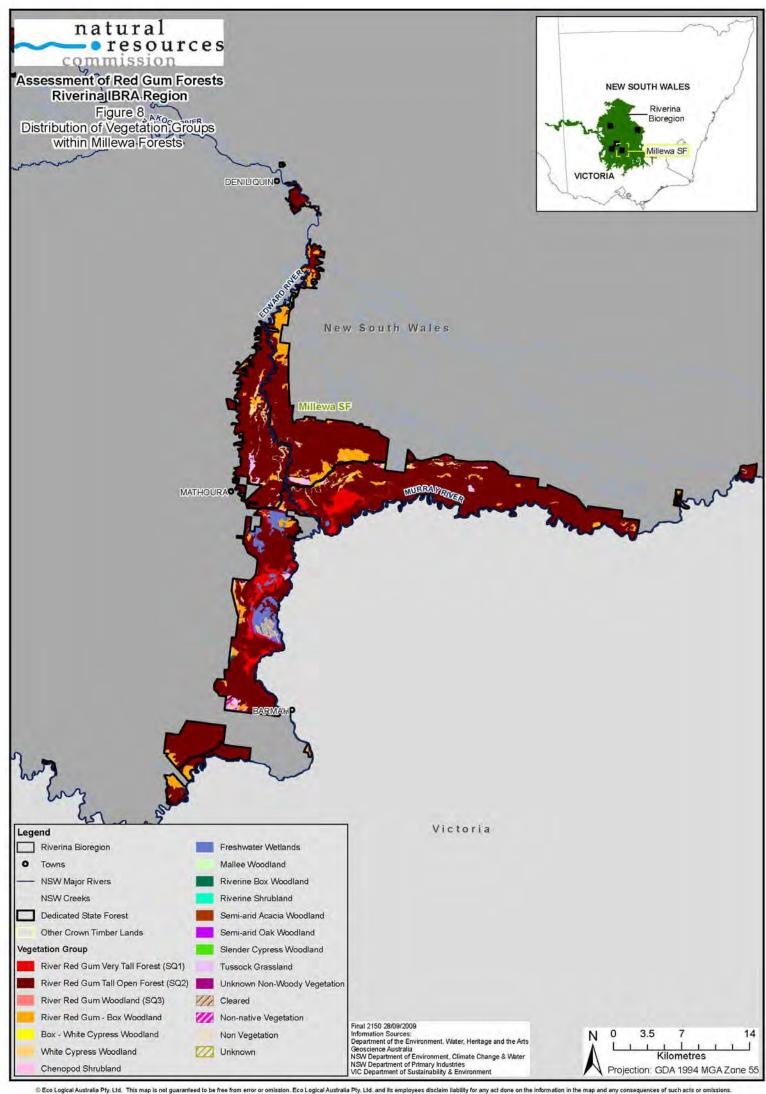


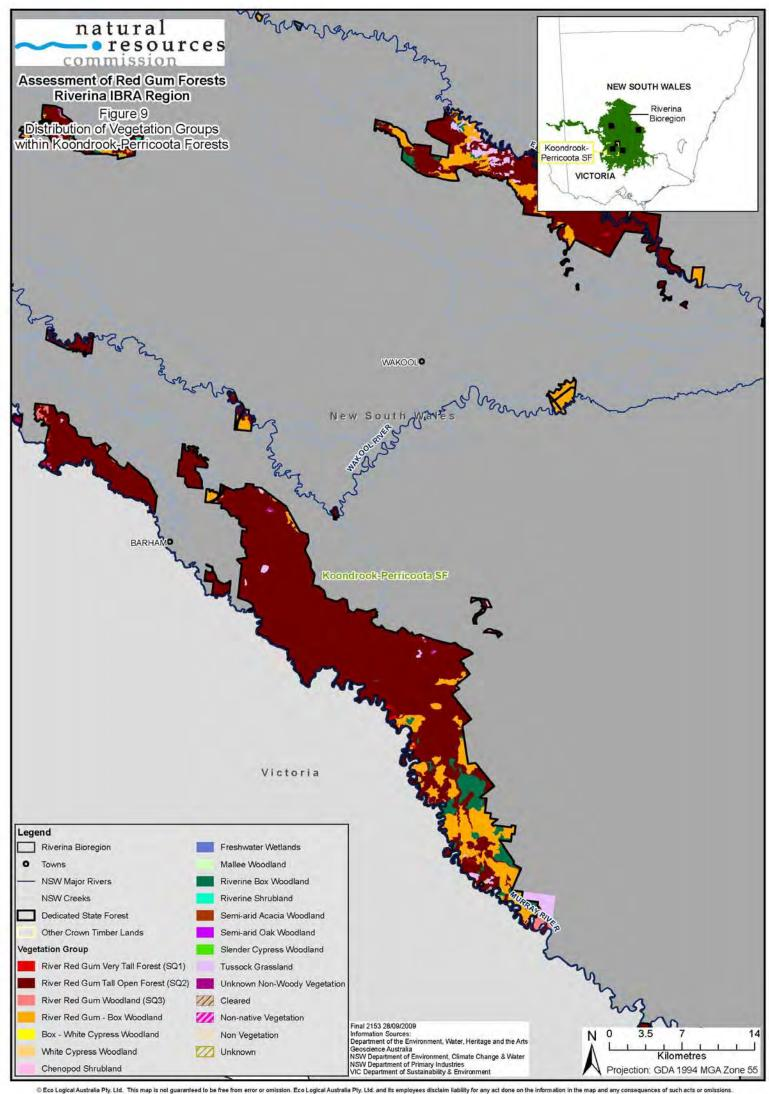


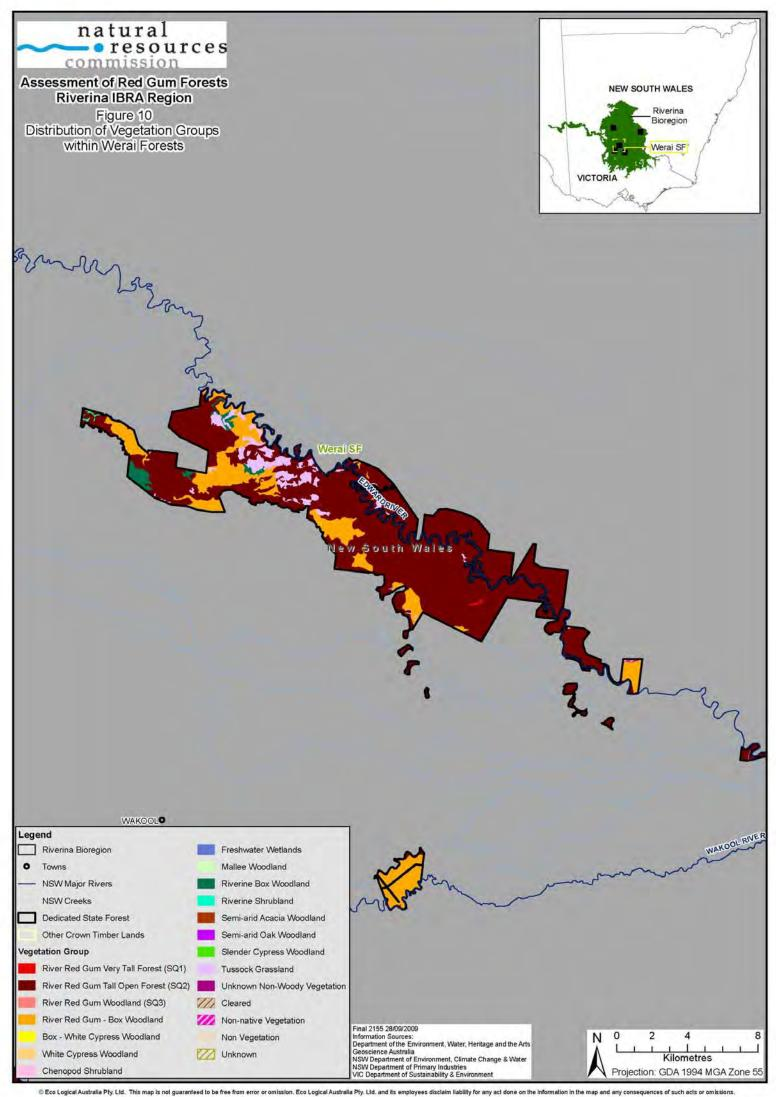


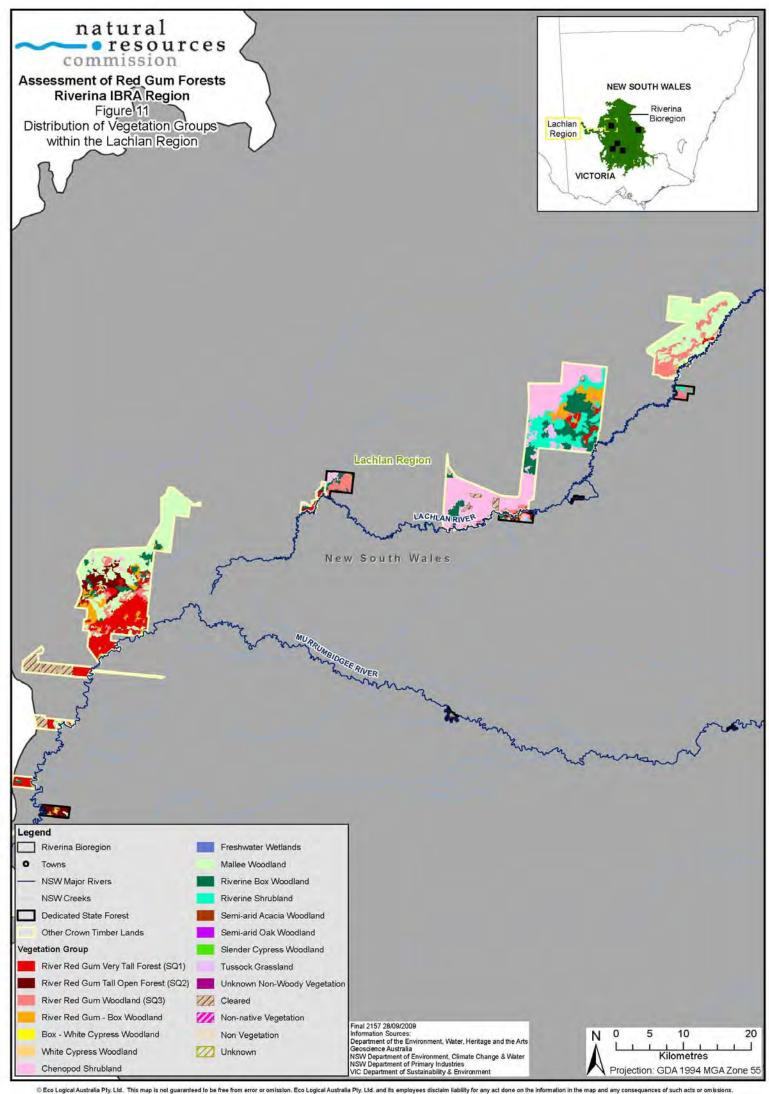


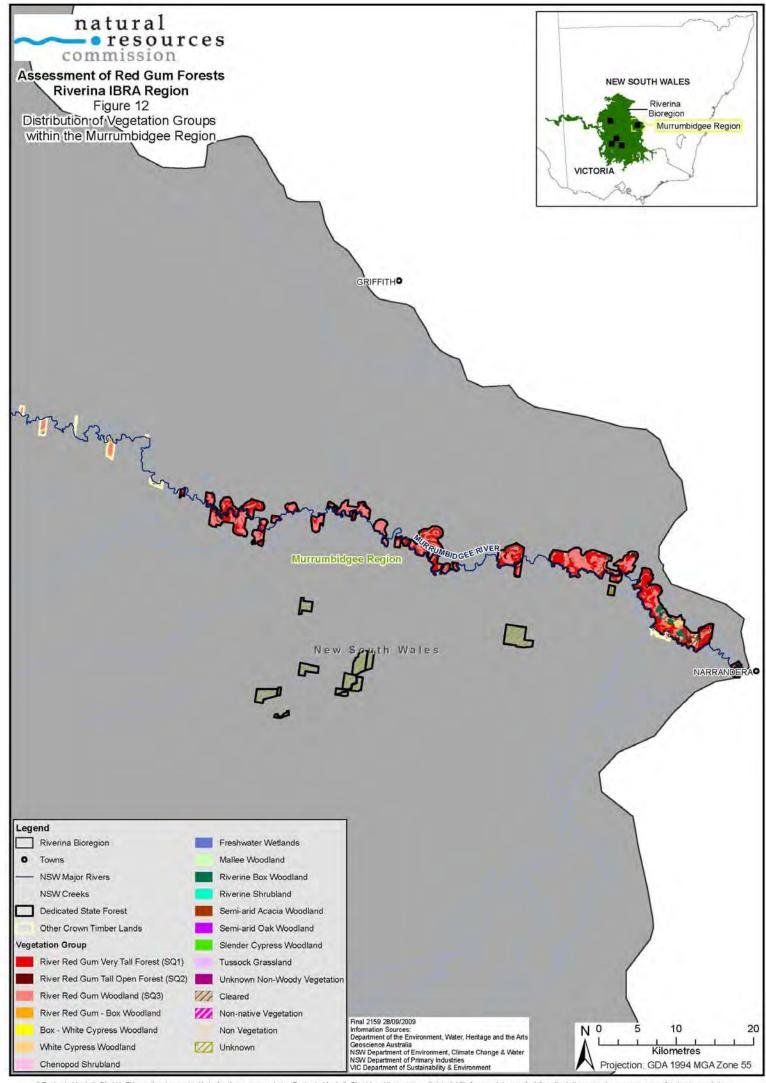


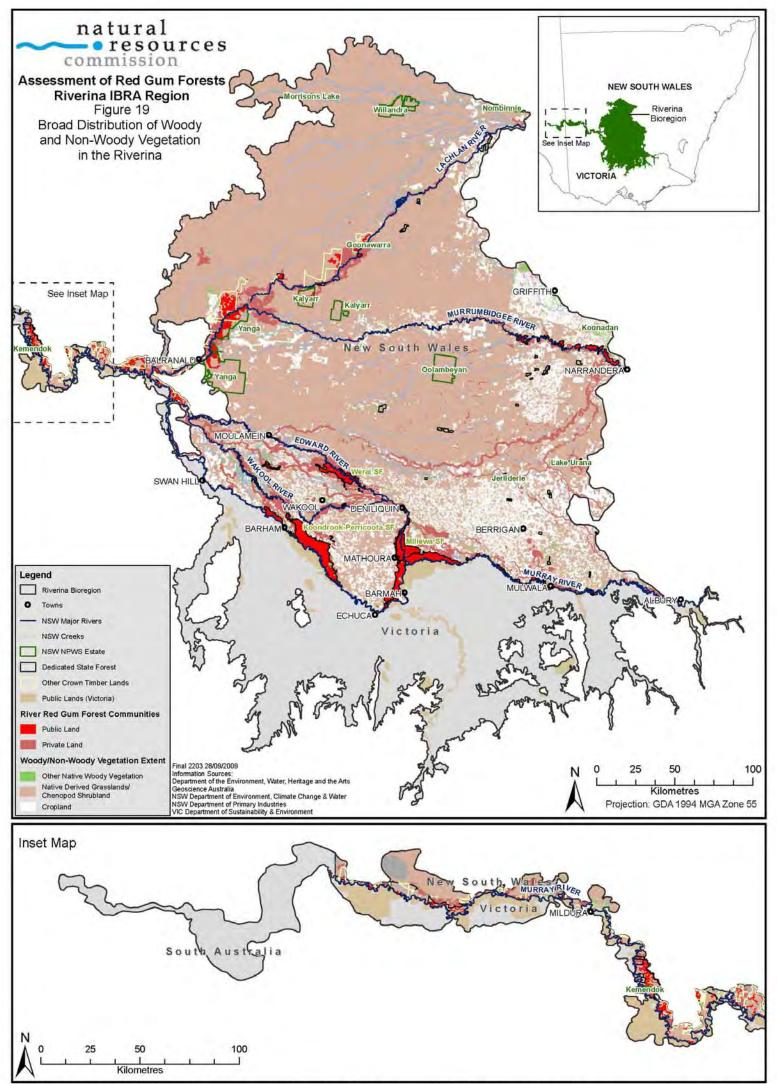


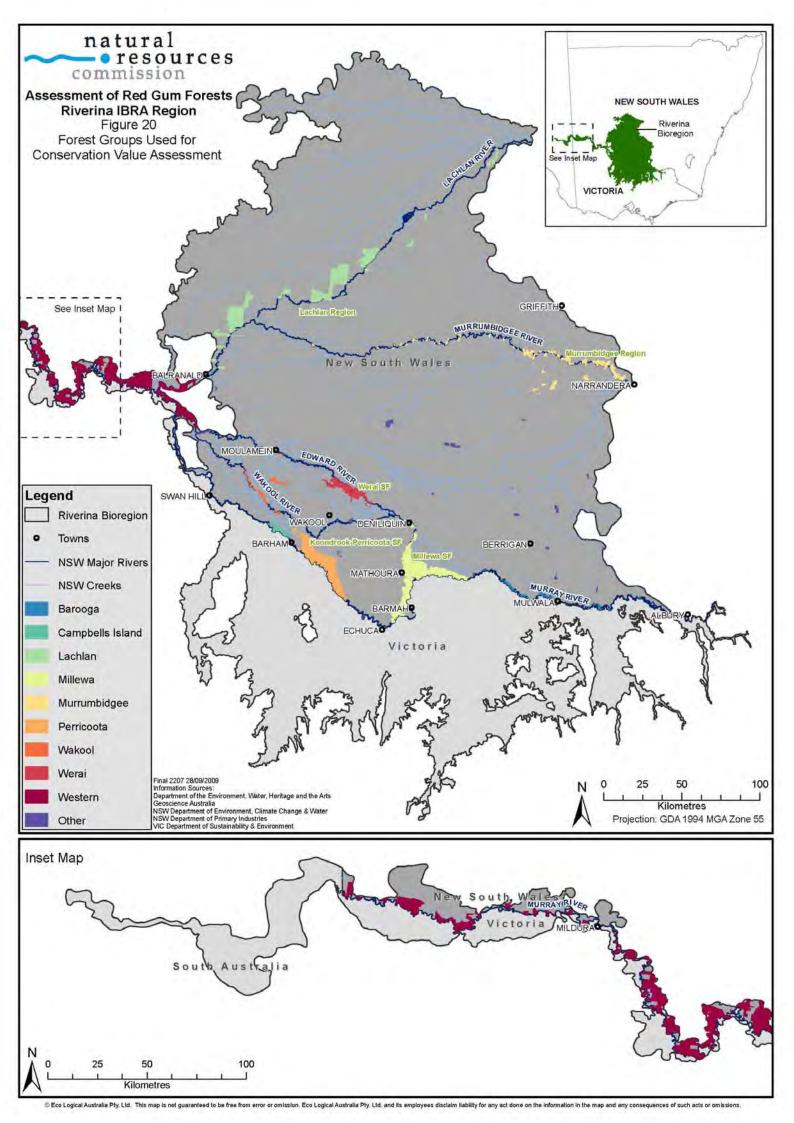


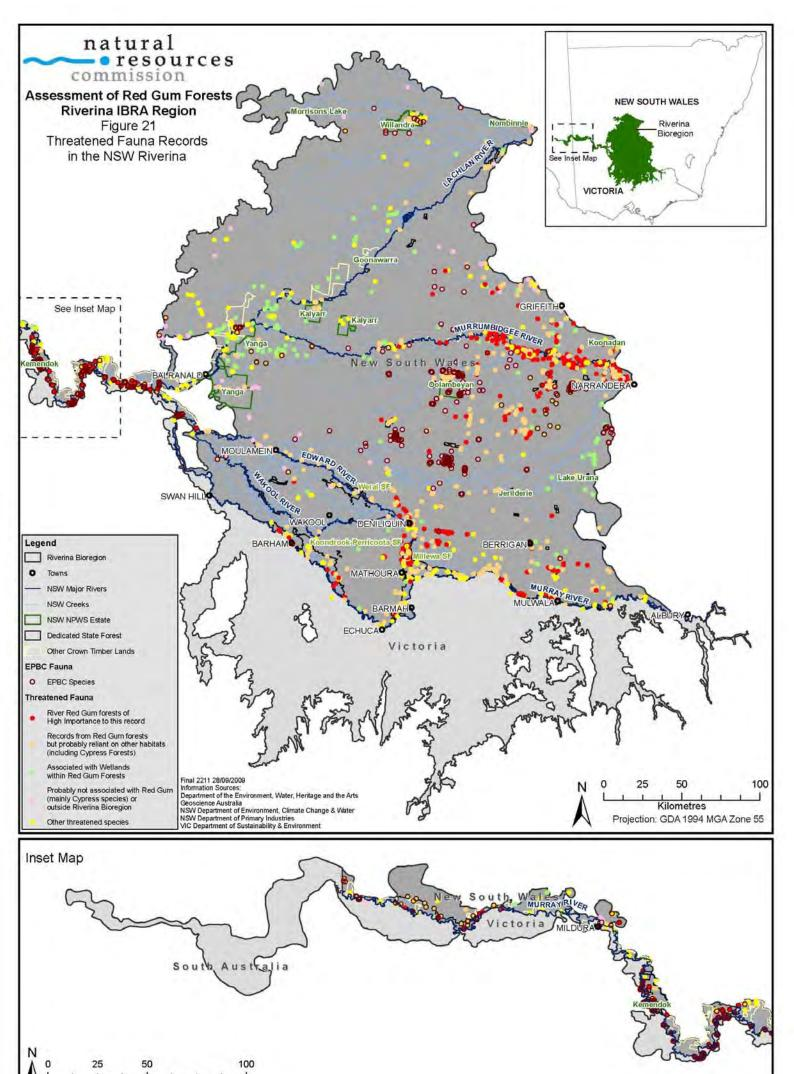




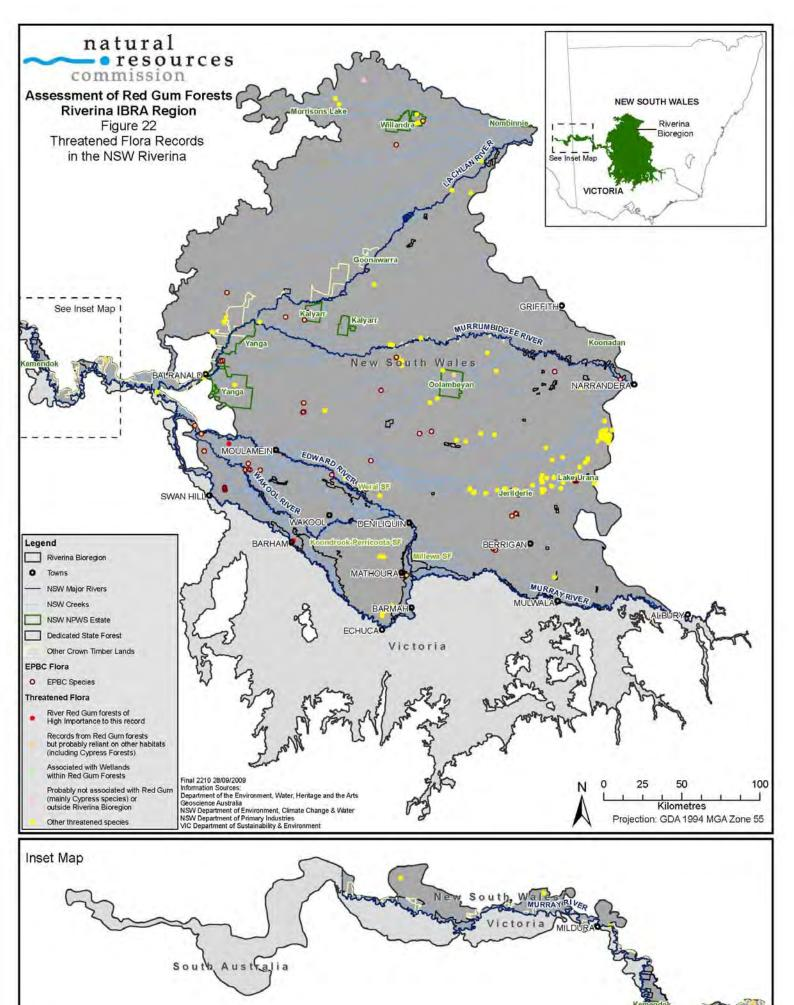




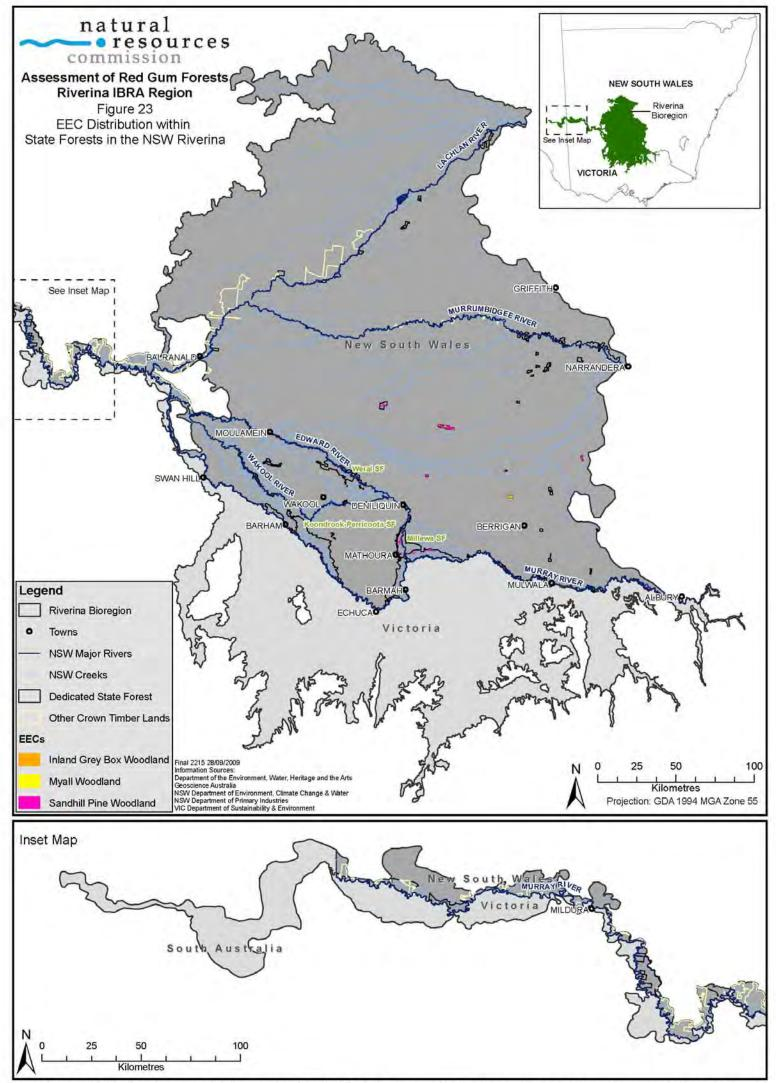


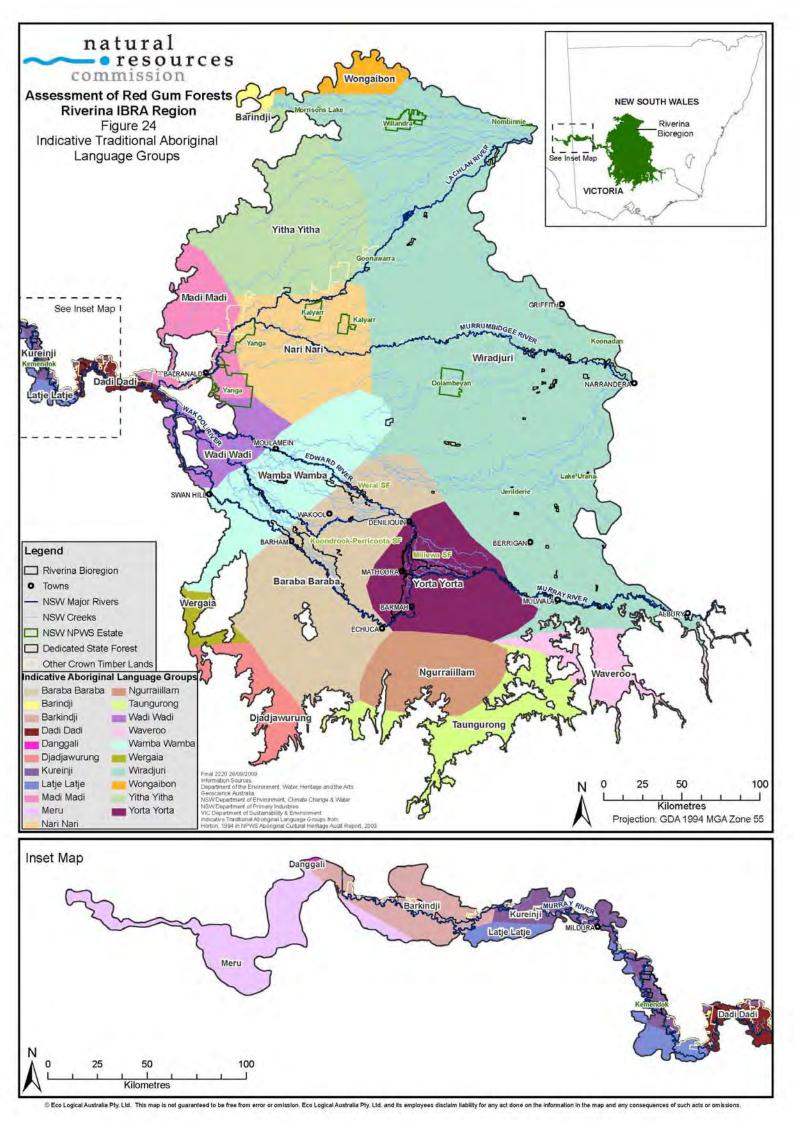


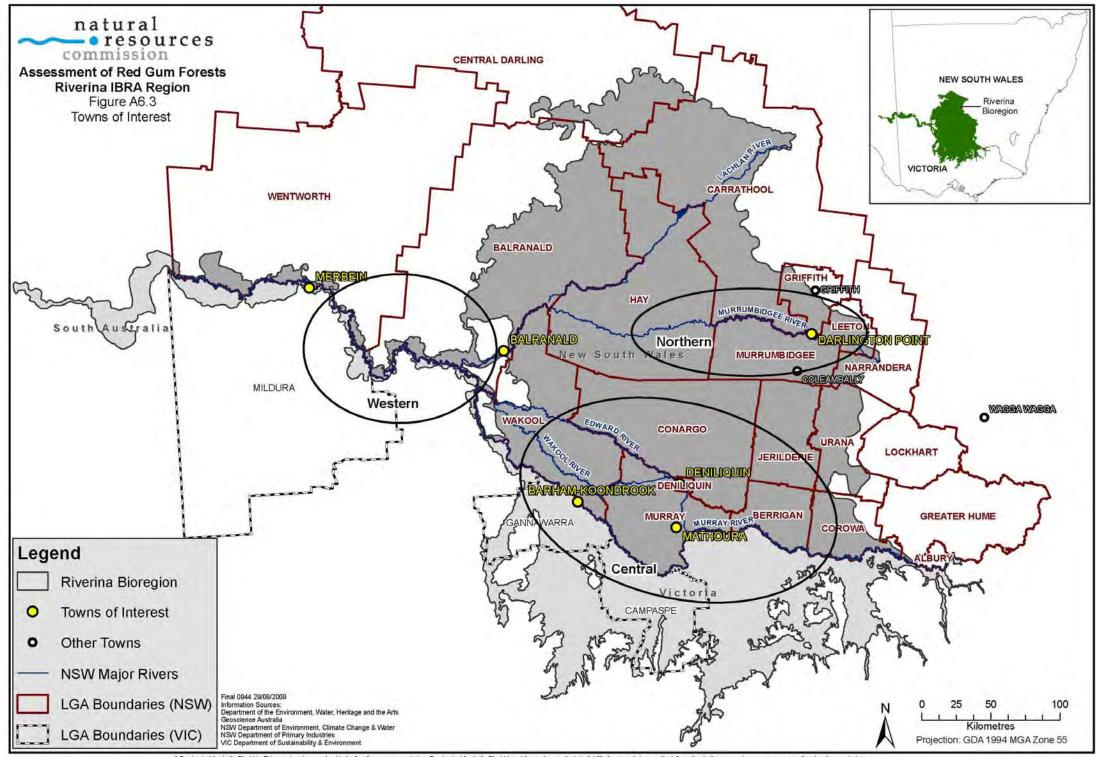
Kilometres

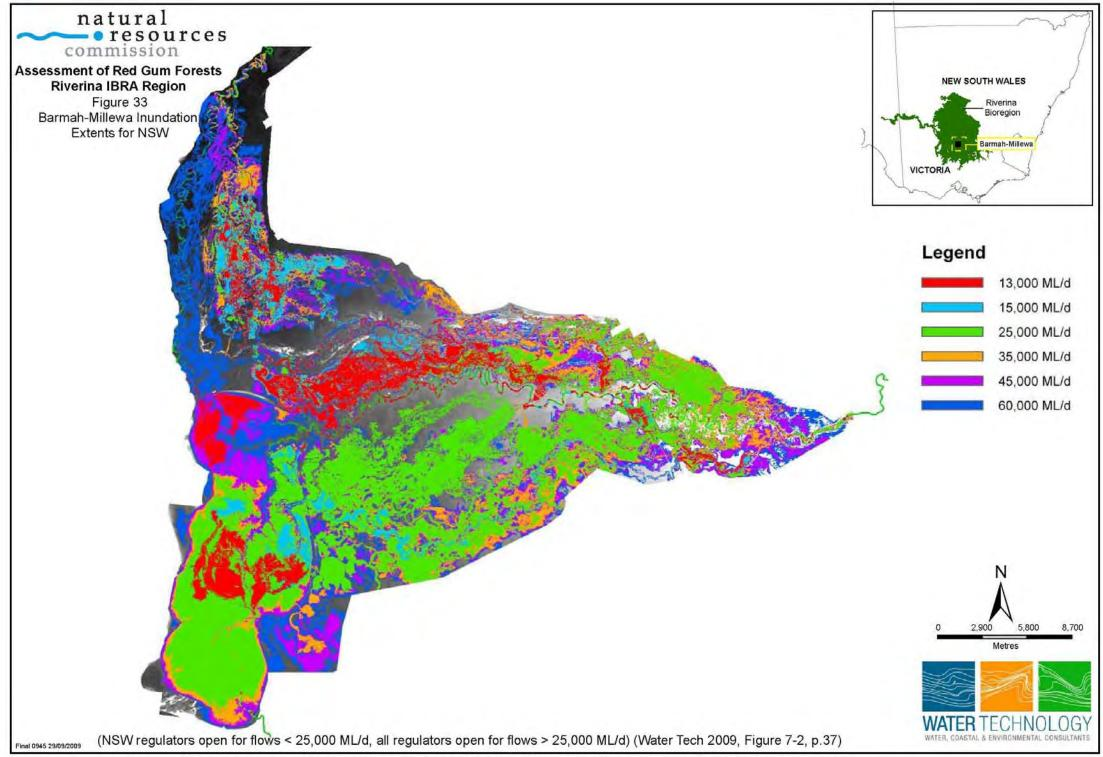


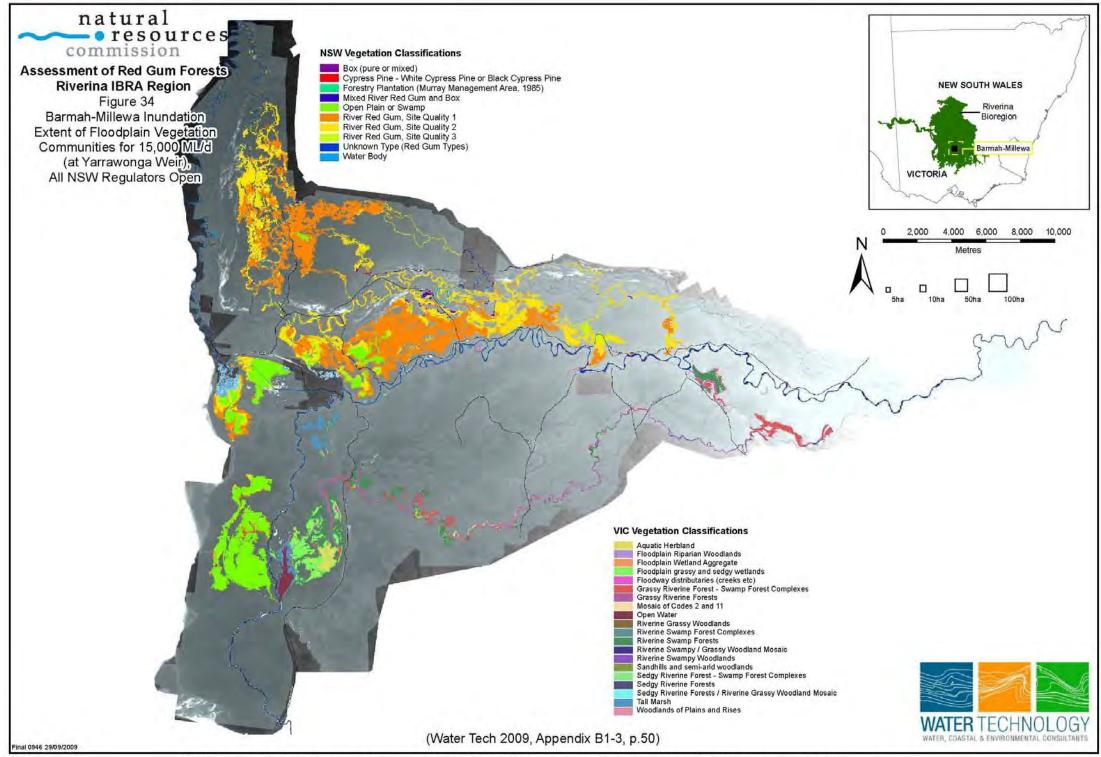


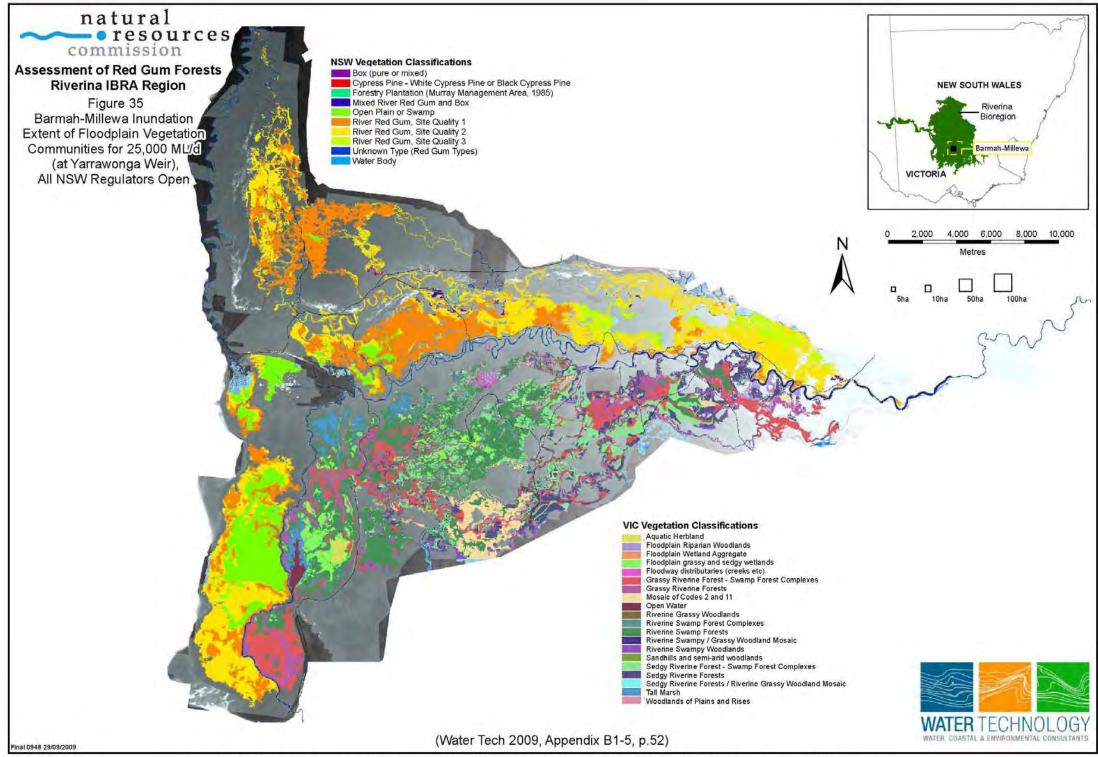


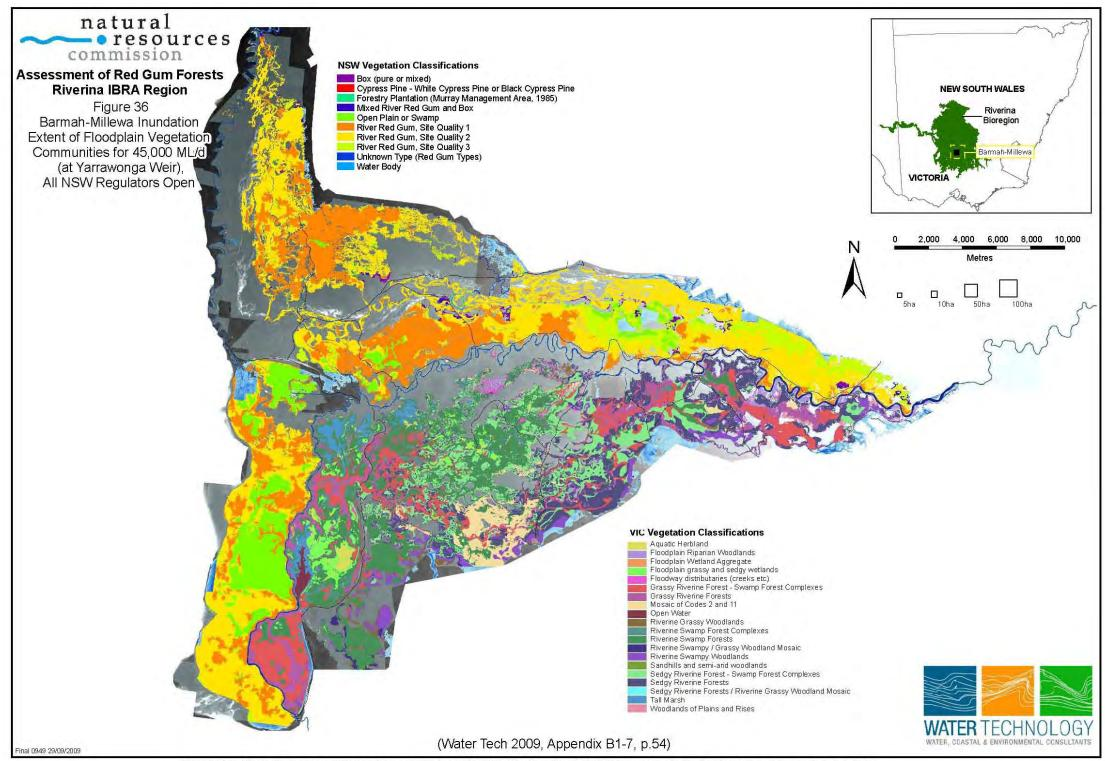


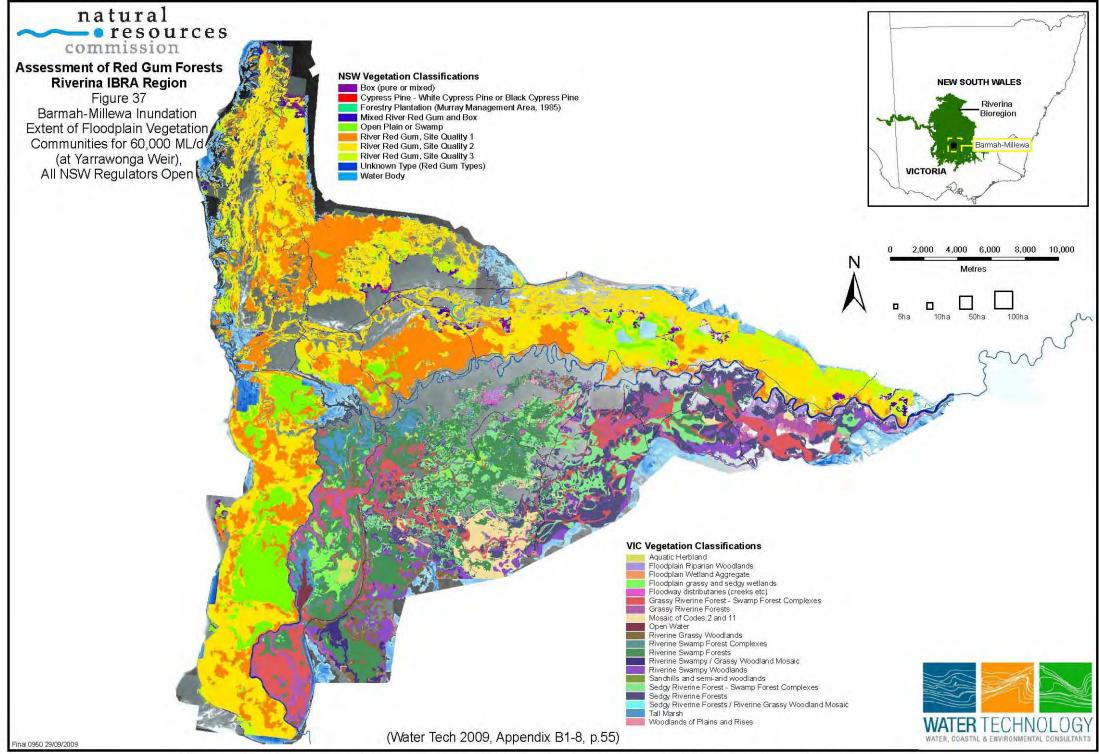


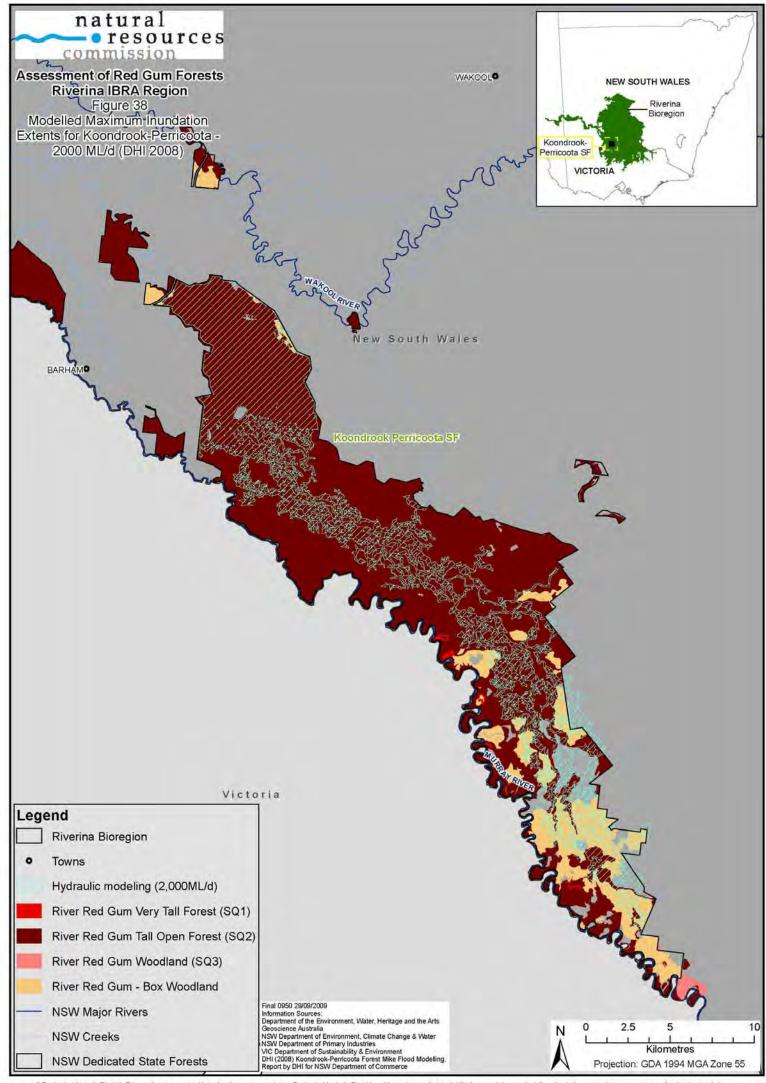


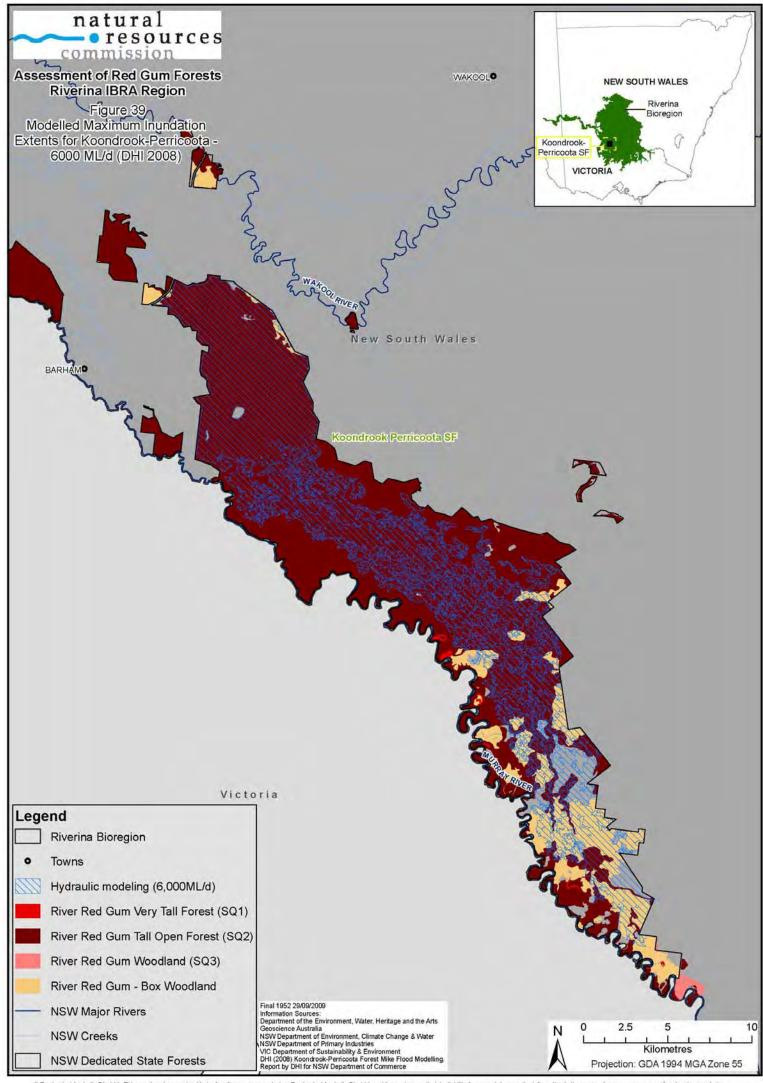


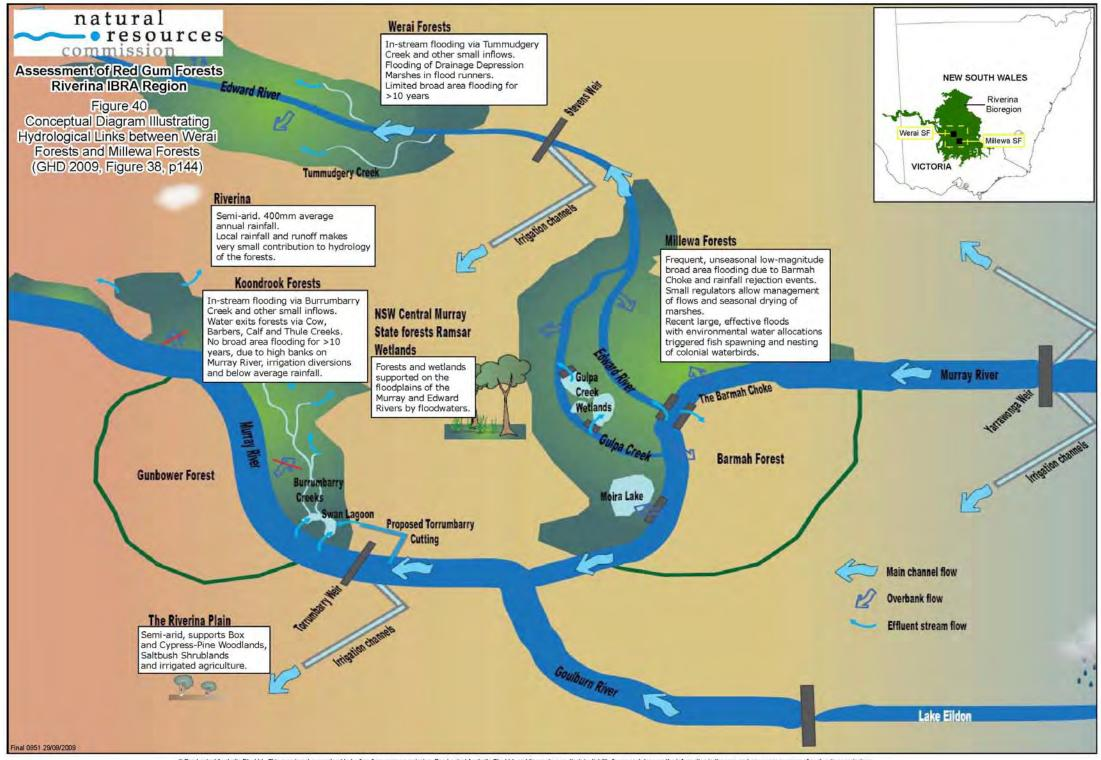












## SUBMISSIONS:

FORESTASSESSMENT
NATURAL RESOURCES COMMISSION
GPO BOX 4206
SYDNEY NSW 2001

PHONE: (02) 8227 4300 FAX: (02) 8227 4399

EMAIL: FORESTS@NRC.NSW.GOV.AU

WWW.NRC.NSW.GOV.AU

